
Pelican Narrows Saskatchewan & Surrounding Area along HWY 135

Presentation By: Weldon McCallum June 10, 2013 LAC Hall – Pelican Narrows SK.

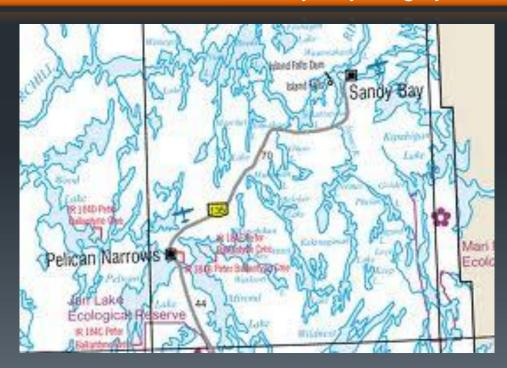
Pelican Narrows



Provincial Highway 135



Runs from Junction 106 to Sandy Bay roughly 121 kms




On this Highway you will see...

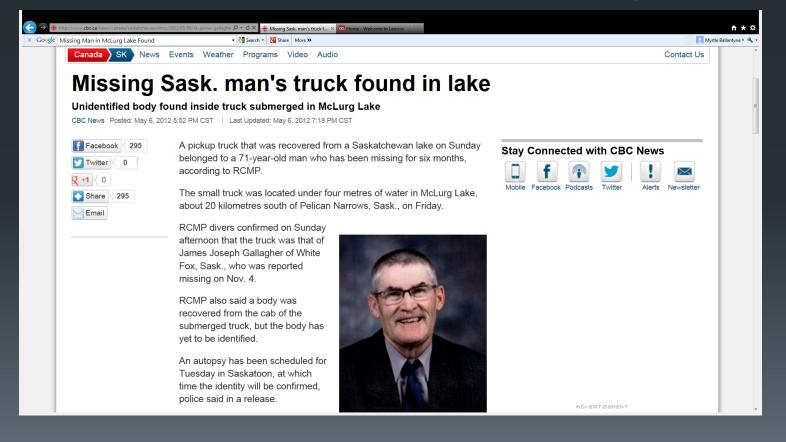
- Roads that are Poorly maintained by the Department of Highways
- Wash Board Ruts on the highway along road side cliffs
- Rocks sticking out of the road
- Deep holes on the road
- Lakes along side of the road without Guard Rails

McLurg Lake





Late James Joseph Gallagher



Community Yeild Sign




Community Stop Sign



Road Side 2 feet from road



Road Side Cliff




Road Narrowed By Rocks On to a Descending Hill





Road Cave In




A Little Hole in the Road???



Road Side Wash Out



No Signs!!!




Narrow Roads = Easy Accidents



Too Many Sharp Turns!!



Average Winter Condition



Vehicle Accident 😊



Our Road Conditions have an impact on our Ambulance

